
#### Henry Shaw's Garden:

Part 1: History of the St. Louis region and

Part 2: Development of the Missouri Botanical Garden David Bogler





"To discover and share knowledge about plants and their environment in order to preserve and enrich life"

-mission of the Missouri Botanical Garden

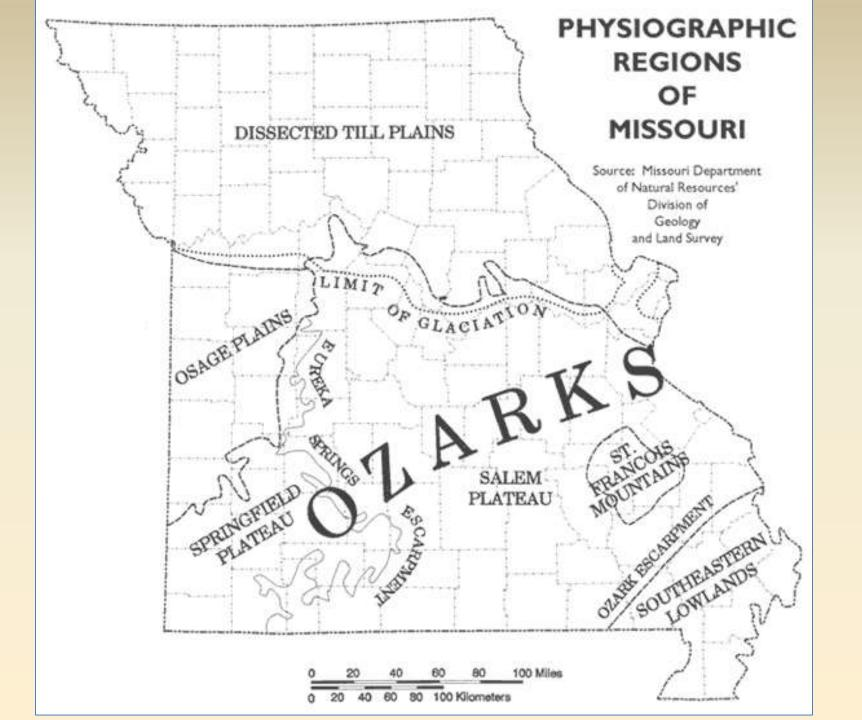
A place for quiet reflection, peace, nature, and intellectual stimulation



Photo: D. Bogler

# Part 1: History of the St. Louis Region

From earliest times to the Civil War




#### Iceland's Múlajökull Glacier with its surrounding drumlins

http://iowapublicradio.org/term/pleistocene-epoch



How St. Louis may have looked in the Illinoian glacial advance

#### Missouri in the Pleistocene



#### Cahokia Mounds

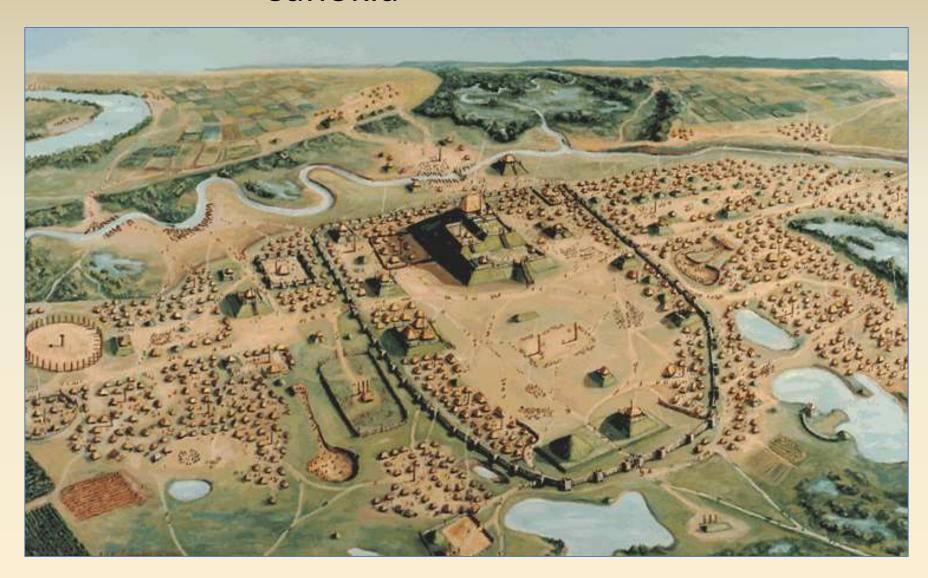







**REU 2012** 


#### Cahokia



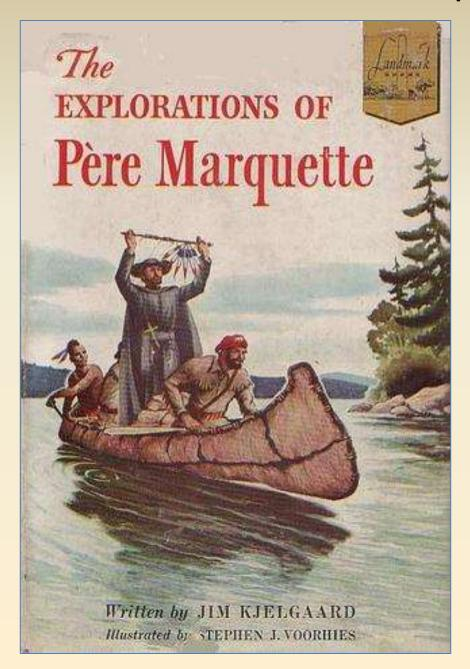


The Big Mound in St. Louis, leveled in 1869

These mounds were built by the Mississippian culture that thrived in this area between 900 A.D. and 1300 A.D.



#### French Explorers







#### **Native Americans**





#### Founding of St. Louis, Feb. 15, 1764

- Pierre Laclede, born in France
- Marie Chouteau, had 4 children with Laclede
- Auguste Chouteau, Laclede's stepson
- Established St. Louis as a fur trading post in 1764
- Named in honor of the French King, Louis IX









Maria

**Auguste** 



### Fur Trading



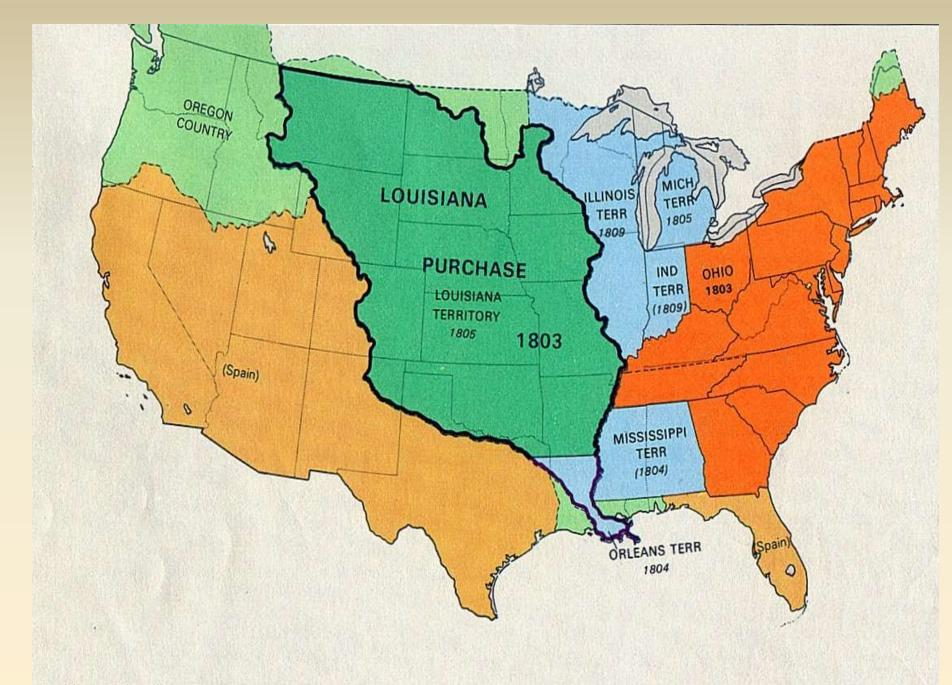
#### Soulard Market – since 1779

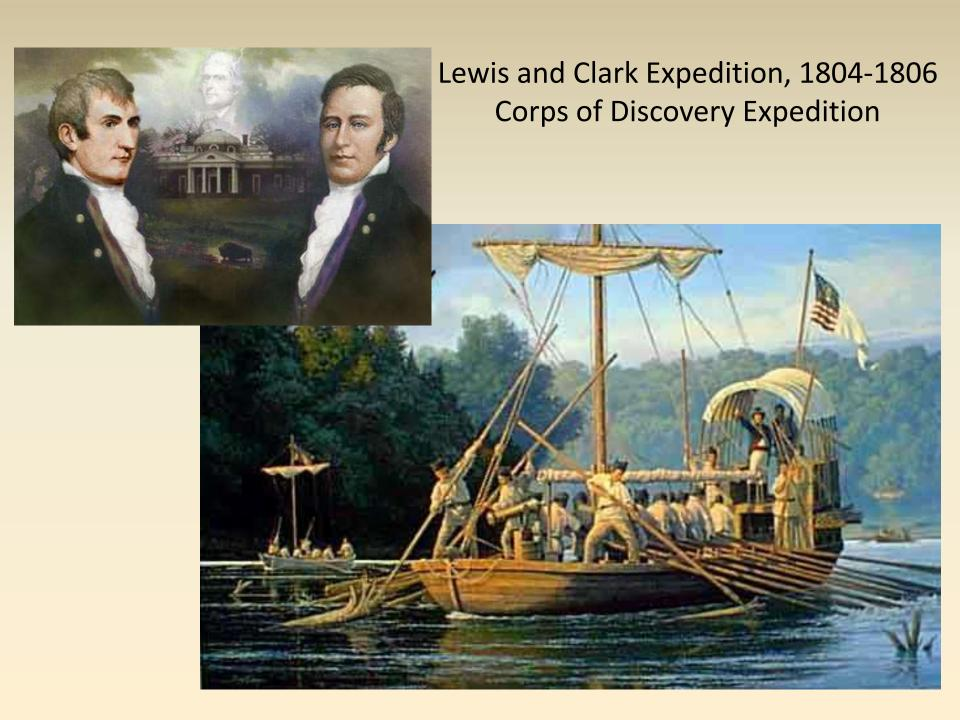


Area in St. Louis given to Antoine Soulard, surveyor general of Upper Louisiana, by the Spanish governor in the 1790s, as payment for his services. Soulard's widow, Julia, stipulated in her will that two city blocks be given to the City of St. Louis for use as a public market. She died on May 9, 1845. Her bequest survives today in the form of the Soulard Market.




**REU 2014** 








#### St. Louis Riverfront in 1804



A watercolor depicting the settlement of St. Louis in 1804, showing the small frame houses spread across the village. The tower of Fort San Carlos, St. Louis' only form of military protection, can be seen flying the French flag in the distance. Missouri History Museum

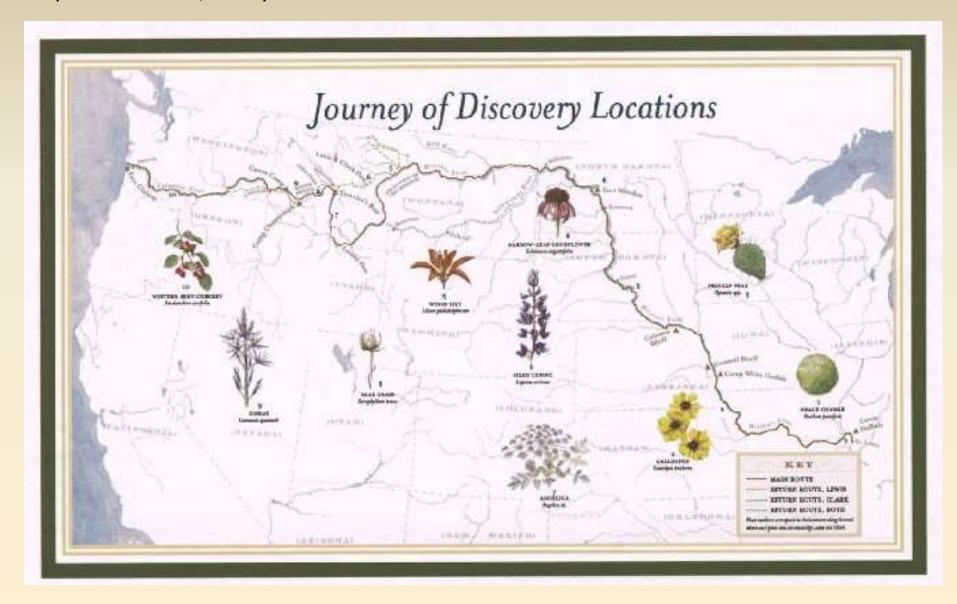
### Captain William Clark Meeting with the Indians of the Northwest Painting by Charles Russell, 1897



#### Lewis and Clark Reach the Pacific



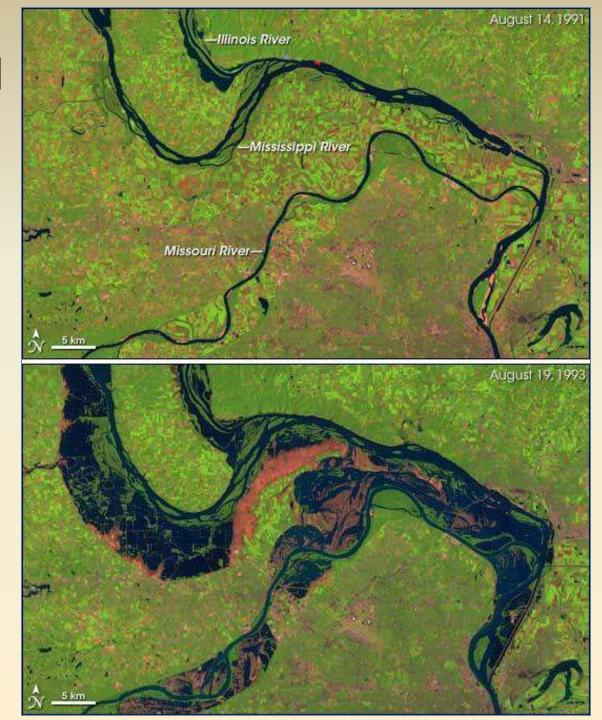
Lewis and Clark collected and described over two hundred types of plants in perfect detail, many of them unknown outside Native American culture.








# Great Flood of 1993





The Zebulon Pike, the first steamboat to reach St. Louis, labors up the Mississippi River for its inaugural landing here on Aug. 2, 1817



Henry Shaw arrived one year later, in 1818, from New Orleans. Transported goods by ship from England, to St. Louis by boat

#### 1818 – Jesuits come to town, Bishop DuBourg Establish St. Louis College, which becomes St. Louis University





#### Yellow Stone at St. Louis, 1832, by George Catlin

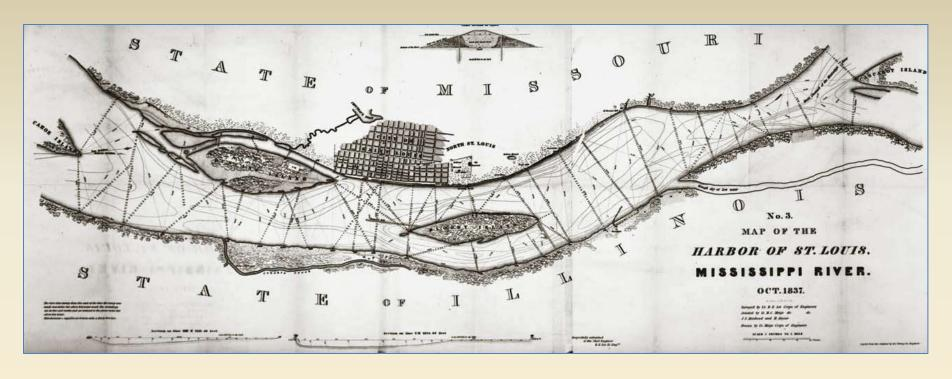


The first steamboat to ascend the Missouri to the mouth of the Yellowstone River. On separate expeditions up the Missouri she carried leading artists George Catlin and Karl Bodmer who chronicled Indian life and the disappearing frontier.

Karl Bodmer – Sioux Indians Racing, 1832




#### St. Louis, 1830s




An 1837 map showing the development of St. Louis along the Mississippi River. The river was the lifeblood of 1830s St. Louis, with steamboats bringing and taking away merchandise from the busy levee. Missouri History Museum.

#### John Caspar Wild's lithograph "View of Front Street, 1840."






#### 1849 – A very bad year for St. Louis



#### The Great Fire

- Engulfed 23 steamboats
- 400 building destroyed, 15 blocks leveled
- Law passed that all future buildings made from brick



#### Cholera Epidemic

- Decimated the immigrant areas on the north and south sides of the city
- 4,547 cholera victims buried.


### St. Louis, 1865



ST. LOUIS.

#### George Engelmann, 1809-1884


- Born in Frankfurt, Germany
- Studied at Universities in Heidelberg, Berlin, and Würzburg
- Got MD degree, but had strong interests in botany, phyllotaxy
- 1832 visits America, St. Louis, sets up successful medical practice
- 1856 a founder and president of St. Louis Academy of Science
- Encouraged Henry Shaw to develop gardens for scientific research




#### Henry Shaw, 1800-1889


#### Founder of Missouri Botanical Garden

- Born in Sheffield, England
- Father ran iron factory
- Schooled at Mill Hill, education in classics, math, science, interest in gardens
- Acquired outlook of a British gentleman
- 1818 Traveled with father to America
- 1819 Henry landed in St. Louis, set up a hardware store
- Goods were purchased by Shaw's uncle in Sheffield, shipped via New Orleans to St. Louis
- Business boomed, retired at age 39
- Toured in Europe for 10 years
- Acquired land west of St. Louis



## Henry Shaw's private school at Mill Hill, former residence of botanist Peter Collinson





Peter Collinson (1694-1768)
Connections with John Bartram in America
Landscaped with exotic plants

# Articles sold by Shaw in hardware store, 1819-1839




Shaw had the kind of hardware, tools and cutlery pioneers would need to make the trip west and set up a new homestead.

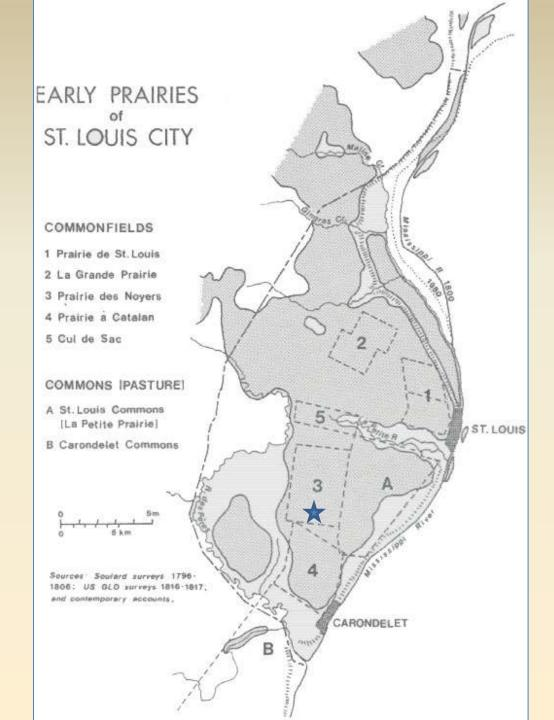
Henry Shaw's Townhouse located at 7th & Locust, constructed in 1850.



A city house Lavishly furnished on the inside Henry lived there alone Entertained visitors



- In the south-central part of today's city lay the **Prairie des Noyers** (noyer = walnut)
- Tower Grove Park and the Missouri Botanical Garden are within this prairie, which was also subdivided into common-field lots.



## Tower Grove House – original east wing




## Tower Grove House – new east wing

**Enlarged for Trelease family** 



## **Tower Grove House in Winter**



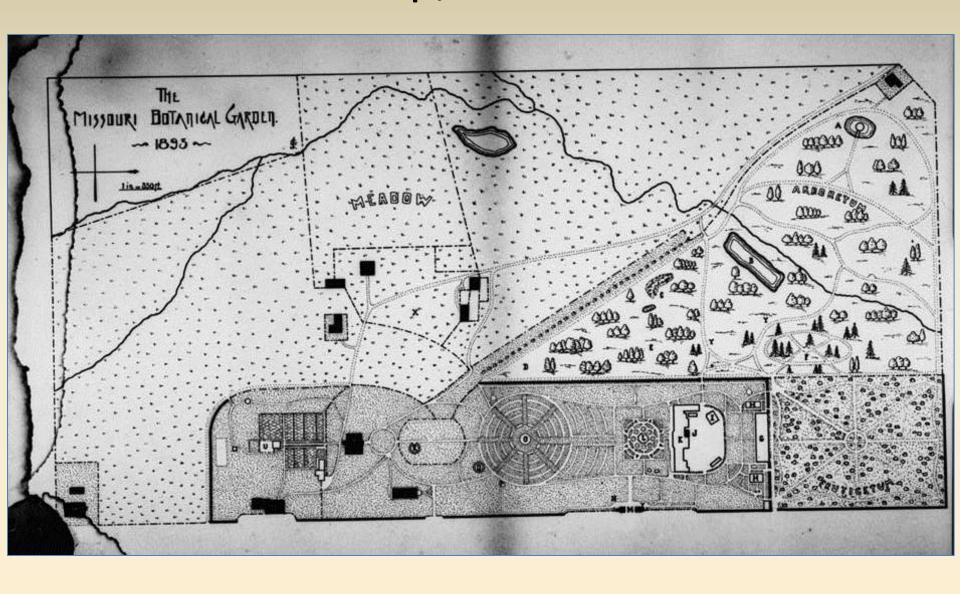
#### **Tower Grove House**





Photo: D. Bogler

# MBG Map, 1855




## Museum Building, 1859



Built at Shaw's direction according to plans by prominent St. Louis architect George I. Barnett, for the purpose of housing the Garden's original library, herbarium and natural history specimens





#### Inside of the Museum Building Today




## 1859 – MBG Opens to the Public



While the garden has always been known informally as "Shaw's Garden," Shaw officially named it The Missouri Botanical Garden.

#### Interlude - Civil War in Missouri and St. Louis

- Population 160,000 in 1860, mostly German and Irish immigrants, mostly pro-Union
- Strong federal arsenal, troop presence at Jefferson Barracks
- St. Louis stayed pro-Union,
   Confederate sympathizers were
   rounded up by
- State government was pro-Southern, rural population pro-Southern or mixed.
- Many skirmishes and a few major battles in Missouri, but no major battles near St. Louis
- Governor fled to Arkansas, General Price raised Confederate army, invaded from Arkansas in 1864




Camp Jackson Affair, rounding up Confederates led to violence, death of 28 people

## Battle of Wilson's Creek, 1861, SW Missouri



# Sterling Price Raid in 1864





#### St. Louis in 1865



A birds-eye illustration of St. Louis in 1865. Missouri History Museum.

# Part 2: Development of the Missouri Botanical Garden


From the Civil War to the Present Day

## St. Louis – 1870s-1900

- People flocked to St. Louis, population quadrupled from 1850 to 1870
- By 1900 St. Louis was fourth largest city in U.S.
- Rich got richer
- Big Companies start-up
  - -Liggett and Meyers Tobacco
  - -Anheuser-Busch
  - -Lambert Pharmacal (Listerine)
  - -Emerson
  - -Ralston-Purina
  - -Monsanto




Anheuser-Busch




Eads bridge - 1874

#### Shaw's Garden Postcard 1870



Note the Pavilion and formal layout

## Statue of 'Juno' in the parterre in the 1890's



## Juno Today, in the Victorian Garden



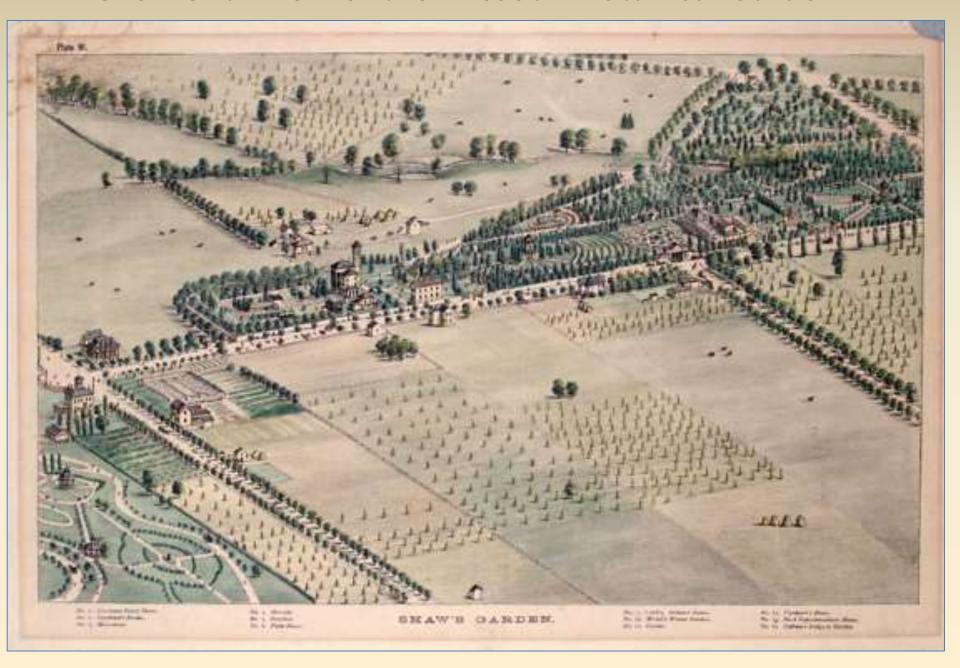
# Observatory, 1890





Photo: D. Bogler

#### 1875 Aerial View of the Missouri Botanical Garden



## Arboretum Planted by Henry Shaw, 1866



The view is to the south east looking from what is now the corner of Vandeventer and Shaw Ave. Tower Grove House, Museum, and the Main Gate are visible in the background, about 1866.

## Linnaean House, 1890



Designed by George Barnett, erected in 1882
Brick and stone, English models
Orangery, allowed overwintering of sensitive plants


## Linnaean House



## Linnaean House Interior



Shaw's Conservatory, from 1859, interconnected display houses



## New Palm House, 1912-1959




## **Reflecting Pools**



Note mismatch with gate

#### **Reflecting Pools**



## Henry Shaw, 1800-1889





#### Henry Shaw School of Botany



Isabel Mulford (1848-1943)
First PhD at Washington
University. "A Preliminary Study
of the Agaves of the United
States..." 1895

#### School of Gardening, 1917

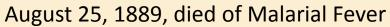



Shaw's first mausoleum, later rejected because of discoloration Victory, symbolized the Victory of Science over Ignorance



## Henry Shaw, 1800-1889







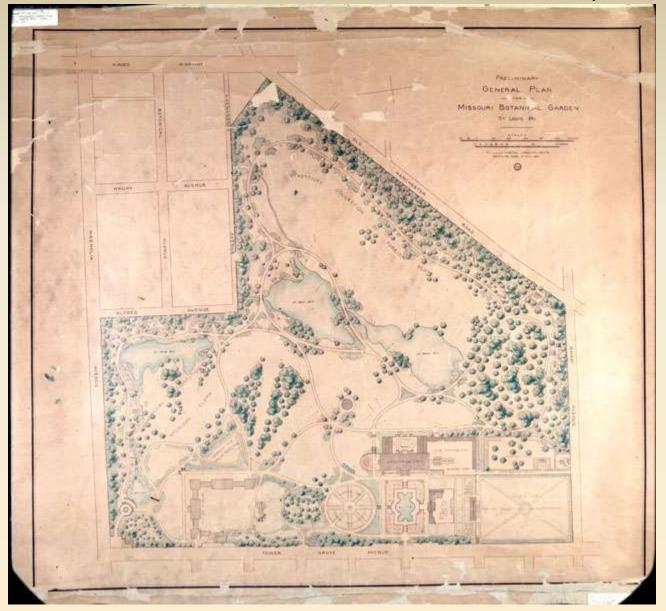


### William Trelease, 1857-1945

- First Engelmann Professor at the Shaw School of Botany, Washington University
- 1885 became First Director
   MBG
- Built up research program, library, and herbarium
- Tried to modernize the Garden grounds
- First president Botanical Society of America, 1894, 1918
- Garden vs. Science Dilemma



#### Plan of the Garden that was never executed, 1897



Frederick Law Olmsted's firm submitted the plan for the future development of the Garden. Only the two ponds were implemented


#### George T. Moore

Director of the Missouri Botanical Garden (1912-1953).


- Started Annals of the Missouri Botanical Garden
- Built new Palm House in 1913
- Air pollution prompts plan to move outside city to Gray Summit, the Arboretum, now Shaw Nature Reserve
- Orchid collection moved
- Garden begins expeditions to tropics, Panama




Air Pollution in St. Louis – November 28, 1939, daytime "Black Tuesday, the day the sun didn't shine"



#### 3 MBG Directors, 1950s to 1970s



Edgar Anderson 1954-1956 Genetics Introgression




Fritz Went 1958-1963 Auxin Climatron




David Gates 1965-1971 Lehmann Bldg.

#### Construction of Climatron – 1959-1960





### Climatron (Infra-Red Photography)



# Climatron




## Old Desert House






## Peter Raven, Director 1971-2010







# John S. Lehmann Building, 1972







## Plant Mounting, Lehmann Building




Joel Swift, REU 2014

#### Construction Begins for Japanese Garden, 1973




Japanese Garden



#### MBG NSF Research Experiences for Undergraduates (REU), 2012




Japanese Garden




# Japanese Garden



#### Japanese garden – Yedo Cherries



Japanese Garden



#### English Woodland Garden Created, 1976



### **English Woodland Garden**





Photo: D. Bogler

## Ridgeway Center, 1982




New entrance for garden, Education Department, Garden Gate Shop, Sassafras Restaurant, auditorium, and floral display area


# Maze Planted, 1986




#### Schoenberg Temperate and Rock Garden, 1989



#### William T. Kemper Center for Home Gardening, 1991



#### William T. Kemper Center for Home Gardening, 1991




### **Butterfly Garden**








Grigg Nanjing Friendship Garden (Chinese Garden), 1995



Grigg Nanjing Friendship Garden (Chinese Garden), 1995



## Monsanto Research Center, 1998



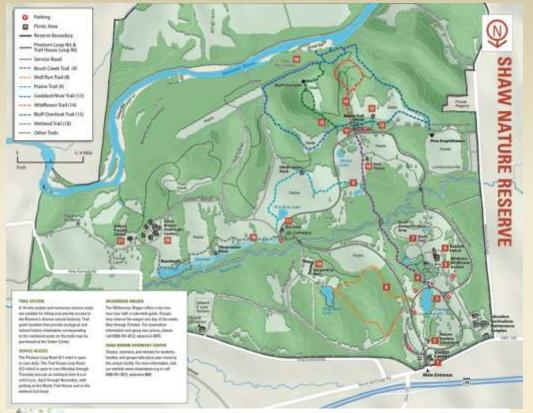
#### Monsanto Center – Herbarium, Laboratory





**REU 2014** 

#### **MBG Shaw Nature Reserve**












### Pinetum Lake, Shaw Nature Reserve



Chapungu: Nature, Man, and Myth, Sculptures, 2007 Shona artists of Zimbabwe






## Niki De Saint Phalle















### George Washington Carver - (1864-1943)

- American botanist, chemist, and inventor.
- Born into slavery in SW Missouri
- College professor, Tuskegee,
   Alabama
- Changed Southern Agriculture crop rotation methods agricultural products
- Philanthropist, dreamer, and Role model



George Washington Carver MBG



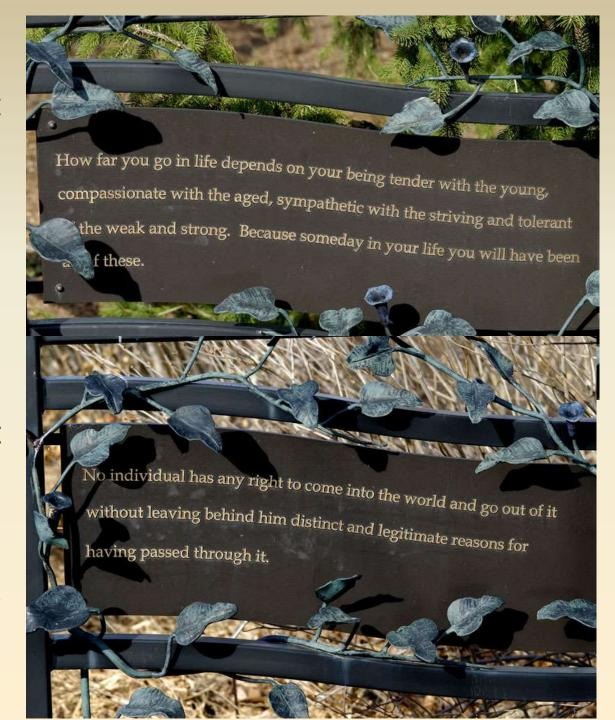
I was born in Diamond Grove, Missouri, about the close of the Great Civil War in a little one-room shanty in the home of Mr. Moses Carver. When was just a mere tot...I literally lived in the woods. I wanted to know every strange stone, flower, insect, bird or beast.

I am no great chemist; I am no great person. I have accomplished no great deeds. I am only a trail blazer. I have tried to point the way. Others, the great of earth, shall probably come along, read these signs, and do the wo


#### G.W. Carver

"Ninety-nine percent of the failures come from people who have the habit of making excuses."

"There is no short cut to achievement. Life requires thorough preparation - veneer isn't worth anything."



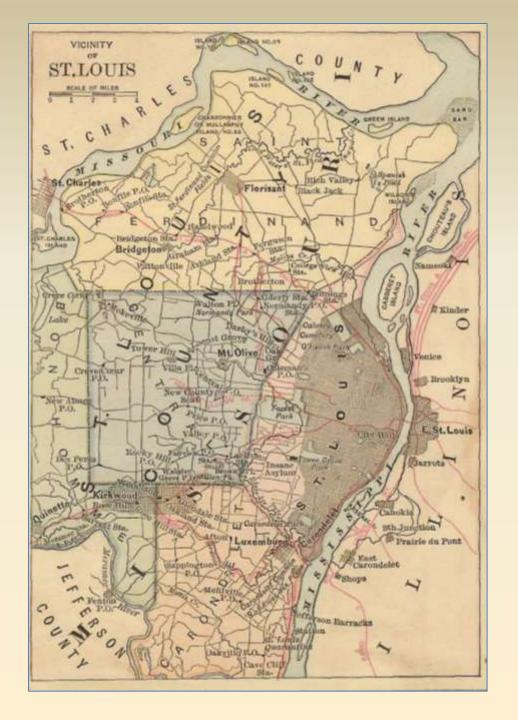
# End







## 








#### George Engelmann 1809 – 1884

- Born and raised in Germany
- Emigrated 1832, established medical practice in St. Louis 1835
- Friend of Asa Gray at Harvard
- Studied cacti and grapes
- Instrumental in describing the flora of the west of North America
- Encouraged and advised Henry Shaw on his garden plans
- Herbarium collections became the start of MBG herbarium



The four full-length sculptures:
Ferdinand von Miller 's William Shakespeare
dedicated 23 April 1878;
Miller's Alexander von Humboldt, dedicated
24 November 1878;
Miller's Christopher Columbus, dedicated 12
October 1886; and
Baron Friedrich Wilhelm von Steuben,
originally commissioned for the 1904 Louisiana
Purchase Exposition; moved to Tower Grove
Park, 1968.



#### **Prehistoric**

- 1. "before written history"
- 2. Major tribes of Missouri:
  - a. Hopewell (500bc-400 ad)
    - -Mound Builders
  - b. Mississipian (900AD-1350 AD)
  - c. Osage and Missourian
    - --Farmers and Hunters
- 3. "Missouri"=land of large canoes

#### Sugarloaf Mound – South St. Louis



This is Sugarloaf Mound, and it is the only Indian mound remaining in St. Louis city limits. The others were all leveled to make room for a growing city. The Osage Nation bought the land and house a few years ago in order to preserve it.



## D. The Missouri Compromise

- 1. In 1819, Missouri applied for statehood
- 2. Sparked debate over the status of slavery
- 3. Compromise:
  - a. Missouri admitted as a slave state (12)
  - b. Maine admitted as a free state (12)
  - c. Southern boundary of MO used to divide free states from slave states

4. Missouri 24<sup>th</sup> state on Aug. 10, 1821











- D. The State Animal
  - --Missouri Mule
- E. State Flower
  - --Hawthorne
- F. State Tree
  - --Flowering Dogwood
- G. State Insect
  - --Honeybee



H. State Bird --Blue Bird

#### I. State Fish

-- Channel Catfish









#### Cahokia










## Steamboats in St. Louis, 1853



# St. Louis Levy - 1852







